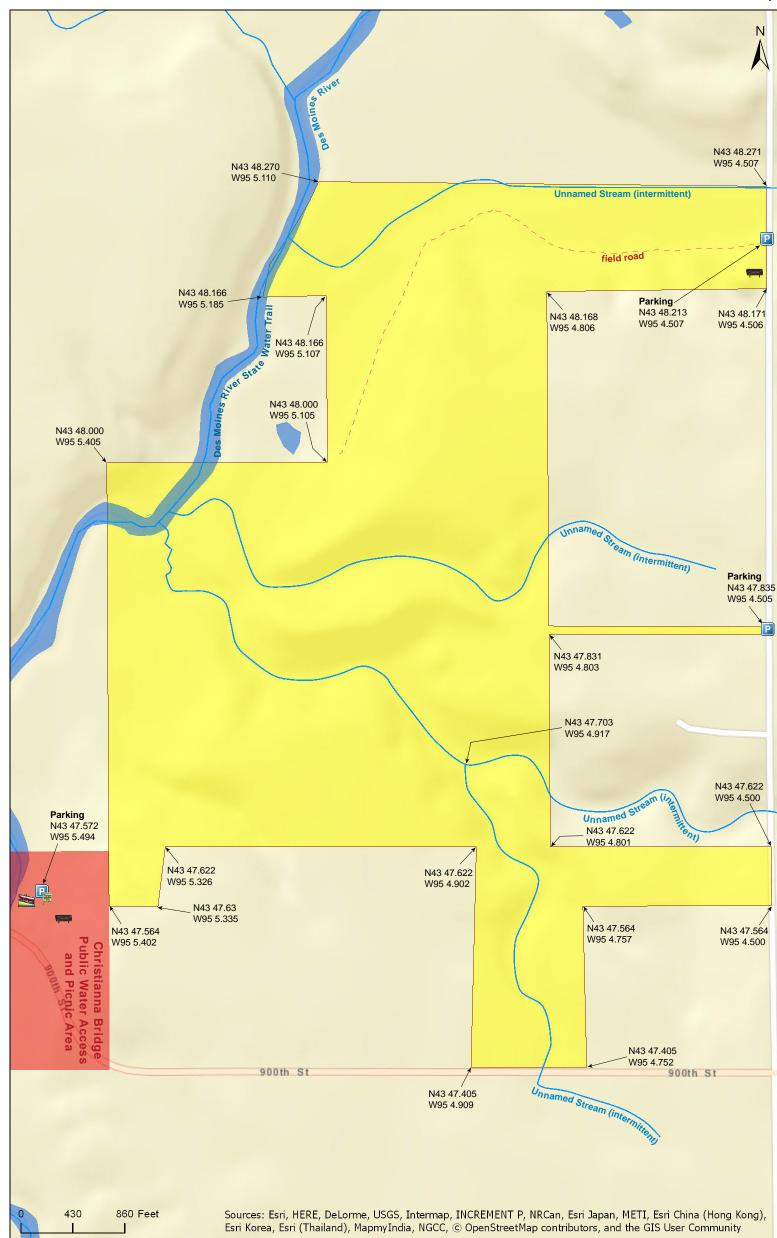
Jackson County



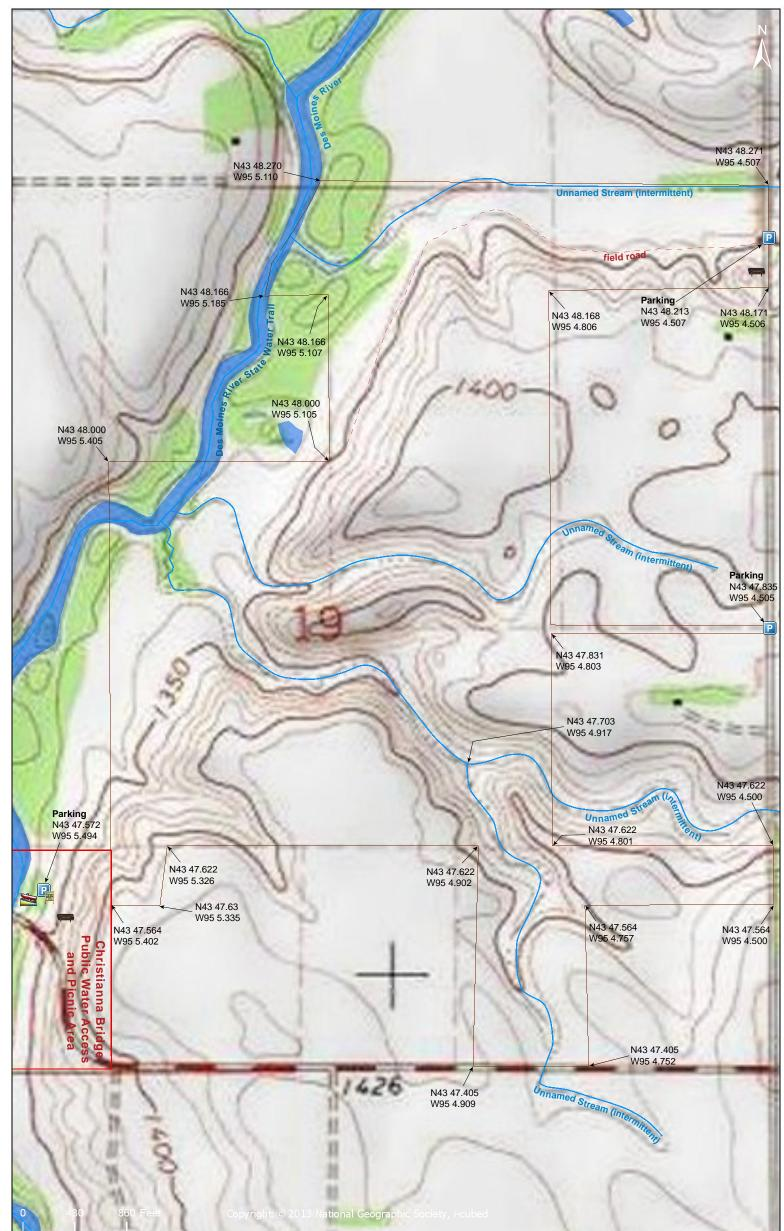
Jackson County



© 2017 MinnesotaSeasons.com. All rights reserved.

Based on Minnesota DNR data dated 10/27/2017

Jackson County

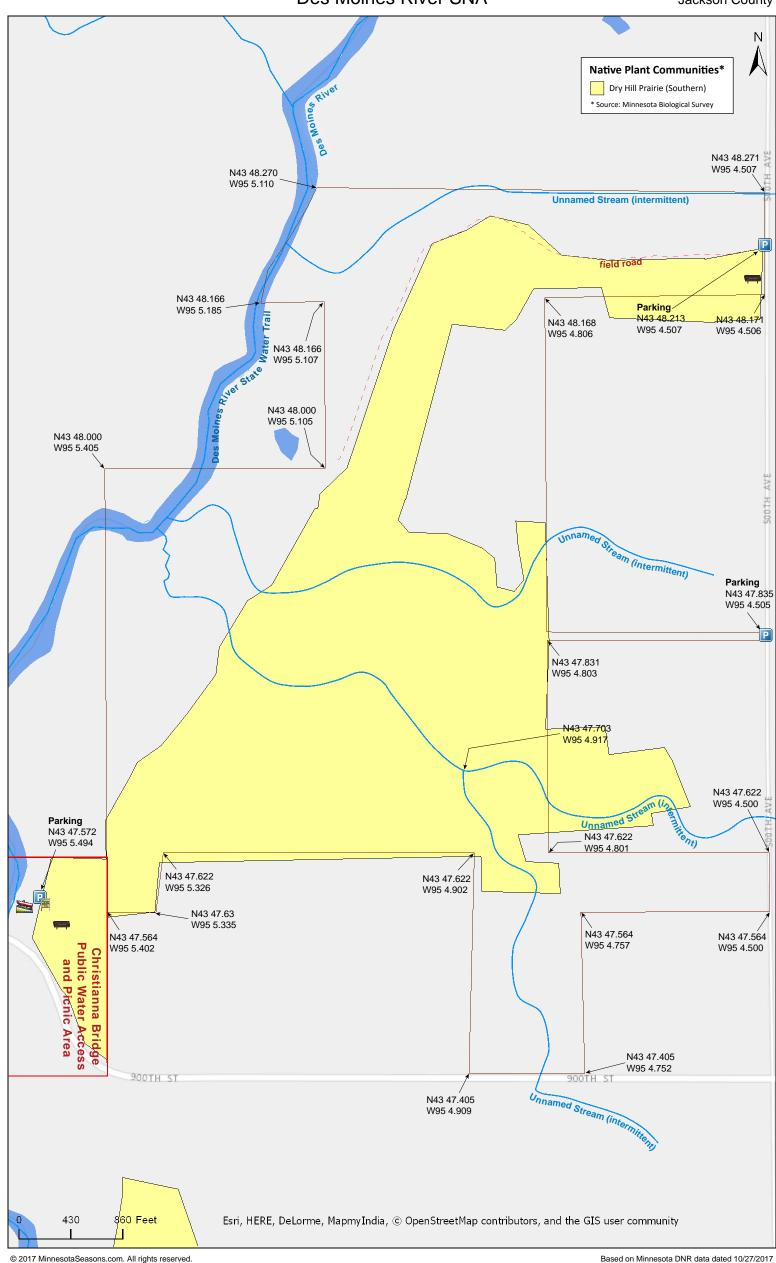


© 2017 MinnesotaSeasons.com. All rights reserved.

Based on Minnesota DNR data dated 10/27/2017

Des Moines River SNA

Jackson County



© 2017 MinnesotaSeasons.com. All rights reserved.

Jackson County



 $\ensuremath{\textcircled{}}$ 2017 MinnesotaSeasons.com. All rights reserved.

Based on Minnesota DNR data dated 10/27/2017

Directions and Notes from Minnesota DNR

Co. Rd. 30

Directions: From Windom 3 miles SE on US 71, then 3 miles S on Co Hwy 79, then 0.9 mile W on Co Rd 30. Park in water access on N. Hike NE into site. **Lat/Lon:** 43.792859, -95.091575

Co. Hwy. 79

Directions: FFrom Windom 3 miles SE on US 71, then 2 miles S on Co Hwy 79. Park in pull-off on W. **Lat/Lon:** 43.803553, -95.075114

This site has no maintained trails or other recreational facilities. The Des Moines River Water Trail passes through this site.

Notes from MinnesotaSeasons.com

Parking

Christianna Bridge Public Water Access and Picnic Area N43 47.572, W95 5.494

Co. Rd. 79, North Field Approach N43 48.213, W95 4.507

Co. Rd. 79, South Field Approach N43 47.835, W95 4.505

Hiking Trails

A well-worn footpath leads from near the southeast corner of the water access parking area to the southwest corner of the SNA.

A two-track field road forms about one-third of the eastern border of the SNA.

A field road leads 0.68 mile from the north Co. Rd 79 parking spot west and then south along the base of a moraine.

Des Moines River State Water Trail

The parking area for this site is the Christianna Bridge Public Water Access, a canoe and boat access and picnic area for Des Moines River State Water Trail. The water trail begins 39 miles north at Talcot Lake and ends at the Minnesota/Iowa border 29 miles to the south.

DISCLAIMER OF WARRANTIES AND LIMITATIONS OF LIABILITY

MinnesotaSeasons.com, The Nature Conservancy, U.S. Department of Agriculture, Forest Service, U.S. Fish and Wildlife Service, the state of Minnesota, the Minnesota Department of Natural Resources, and their employees, make no representations or warranties, express or implied, with respect to the use of or reliance on the data provided herewith, regardless of its format or means of transmission. There are no guarantees or representations to the user as to the accuracy, currency, completeness, suitability or reliability of this data for any purpose. THE USER ACCEPTS THE DATA AND/OR SOFTWARE "AS IS" AND ASSUMES ALL RISKS ASSOCIATED WITH ITS USE.

IN NO EVENT SHALL MINNESOTASEASONS.COM, TNC, USDA-FS, USFWS, OR MNDNR BE LIABLE FOR ANY DIRECT, INDIRECT, INCIDENTAL, SPECIAL, EXEMPLARY, OR CONSEQUENTIAL DAMAGES (INCLUDING, BUT NOT LIMITED TO, PROCUREMENT OF SUBSTITUTE GOODS OR SERVICES; LOSS OF USE, DATA, OR PROFITS; OR BUSINESS INTERRUPTION) HOWEVER CAUSED AND ON ANY THEORY OF LIABILITY, WHETHER IN CONTRACT, STRICT LIABILITY, OR TORT (INCLUDING NEGLIGENCE OR OTHERS) ARISING IN ANY WAY OUT OF THE USE OF THIS DATA, EVEN IF ADVISED OF THE POSSIBILITY OF SUCH DAMAGE OR FOR ANY CLAIM BY ANY OTHER PARTY.

Your use of the data is acceptance on your part of the terms and conditions set forth herein.